

#### **PUBLIC NOTICE**

NOTICE IS HEREBY GIVEN THAT the Tooele City Planning Commission will meet in a business meeting scheduled for <u>Wednesday, May 28, 2025</u> at the hour of 7:00 p.m. The meeting will be held in the City Council Chambers of Tooele City Hall, located at 90 North Main Street, Tooele, Utah.

We encourage anyone interested to join the Planning Commission meeting electronically through Tooele City's YouTube channel by logging onto <a href="www.youtube.com/@tooelecity">www.youtube.com/@tooelecity</a> or searching for our YouTube handle <a href="@tooelecity">@tooelecity</a>. If you would like to submit a comment for any public hearing item you may email <a href="mailto:pcpubliccomment@tooelecity.gov">pcpubliccomment@tooelecity.gov</a> any time after the advertisement of this agenda and before the close of the hearing for that item during the meeting. Emails will only be read for public hearing items at the designated points in the meeting.

#### **AGENDA**

- 1. Pledge of Allegiance
- 2. Roll Call
- 3. **Public Hearing and Decision** on a Conditional Use Permit request by Tooele City Parks and Recreation Department to authorize the use of "Public Buildings, Facilities and Parks" to occur on property located at the north west corner of the intersection of Vine Street and Droubay Road on 1.44 acres in the R1-7 Residential zoning district.
- 4. City Council Reports
- 5. Review and Decision Minutes of the Planning Commission meeting held May 14, 2025.
- 6. **Planning Commission Training** Conditional Use Permits and Community Development Department Processes and Responsibilities.
- 7. Adjourn

Pursuant to the Americans with Disabilities Act, individuals needing special accommodations during this meeting should notify Kent Page, Tooele City Planner prior to the meeting at (435) 843-2132.



#### STAFF REPORT

May 23, 2025

**To:** Tooele City Planning Commission

Business Date: May 28, 2025

**From:** Planning Division

Community Development Department

**Prepared By:** Kent Page, City Planner / Zoning Administrator

Re: Oquirrh Hills Golf Course West Parking Lot – Conditional Use Permit Request

Application No.: 2025050

Applicant: Tooele City Corporation

Contact: Darwin Cook

Property Owner: Tooele City Corporation

Project Name: Oquirrh Hills Golf Course West Parking Lot

Project Location: 1255 Middle Canyon Road (NWC, Vine Street & Droubay Road)

Zoning: R1-7 Acreage: 1.44

Request: Conditional Use Permit approval to allow "Public Buildings, Facilities & Parks"

#### **BACKGROUND**

Tooele City Parks and Recreation Director, Darwin Cook has requested a Conditional Use Permit to authorize the use of "Public Buildings, Facilities & Parks" on the northwest corner of Vine Street and Droubay Road. Approval of the Conditional Use Permit will facilitate the construction of a paved 74 stall parking lot with a water detention basin. The new parking lot will serve the Oquirrh Hills Golf Course. "Public Buildings, Facilities & Parks" requires a Conditional Use Permit in the R1-7 zoning district which this property is currently zoned.

## **ANALYSIS**

**Zoning**. The subject property is in the R1-7 zoning district (see Exhibits A & B). "Public Buildings, Facilities & Parks" is a Conditional Use and requires approval by the Planning Commission.

The purpose of the R1-7 zoning district is:

to provide a range of housing choices to meet the needs of Tooele City residents, to offer a balance of housing types and densities, and to preserve and maintain the City's residential areas as safe and convenient places to live. These districts are intended for well-designed residential areas free from any activity that may weaken the residential strength and integrity of these areas. Typical uses include single-family dwellings and two-family dwellings in appropriate locations within the City. Also allowed are parks, open space areas, pedestrian pathways, trails and walkways, utility facilities and public service uses required to meet the needs of the citizens of the City.

Oquirrh Hills Golf Course is a decade-old City-owned facility and is classified as open space. A parking lot is



certainly a needed aspect of a golf course. The proposed location of the parking lot was formerly used as Tooele County Trailhead and parking lot for the trailhead and the golf course. There is a need for additional parking and this is the best location as it has historically been used for overflow parking for the golf course. The City does not have a required parking standard for golf courses.

The Oquirrh Hills Golf Course is an extremely popular and well attended golf course and as such the parking lot often fills and parking overflows to Vine Street to the south. This parking lot is necessary to contain the parking generated by the golf course and provide an alternate location for vehicular parking for patrons when the main parking lot is full.

All adjacent properties to the north, east, south, and west, are also zoned R1-7. The property uses of adjacent properties are: to the north – Oquirrh Hills Golf Course; east – Golf Course Clubhouse and parking; south – (across Vine Street) Elks Lodge; and west – Vine Street Townhomes.

#### Site Plan

The applicant has provided a Site Plan engineered and designed by the Tooele City Engineer, showing the 74 paved parking stalls with the water detention basin in Exhibit C. The parking lot dimensions meet City regulations.

Landscaping. The application does not provide a landscape plan for the parking lot. The Oquirrh Hills Golf Course Director is designing a landscape plan in conjunction with the City's Parks and Recreation Director. Staff have added a condition requiring that the parking lot landscaping comply with all of the landscaping requirements as found in Tooele City's parking lot landscaping ordinance, TCC 7-4-9. The planting of trees on the west end of the site is encouraged to provide a buffer for the adjacent residents.

<u>Criteria for Approval</u>. The criteria for review and potential approval of a Conditional Use Permit request is found in Sections 7-5-3(3) and (4) of the Tooele City Code. This section depicts the standard of review for such requests as:

- (3) Procedure. At the public hearing, testimony may be given by the applicant and all other persons either in support of or in opposition to the application. The Planning Commission may take the application under advisement, but shall render its determination within 30 days of the date of the hearing.
- (4) Approval. The Planning Commission shall approve the conditional use application if reasonable conditions are proposed, or can be imposed, to mitigate the reasonably anticipated detrimental effects of the proposed use. If the reasonably anticipated detrimental effects of a proposed conditional use cannot be substantially mitigated by the proposal or the imposition of reasonable conditions to achieve compliance with applicable standards, the conditional use may be denied.

*Findings of Fact*. As a part of the approval or denial of a Conditional Use Permit a finding of fact according to Sections 7-5-4 of the Tooele City Code is required. This section depicts the standard for findings of fact:

Prior to approving or denying a Conditional Use Permit application the Planning Commission shall make, in the business meeting at which the public hearing is conducted or the permit is approved or denied, a finding of the following facts:

- (1) The reasonably anticipated detrimental effects of the proposed use upon adjacent and nearby persons and properties;
- (2) The evidence identified regarding the identified reasonably anticipated detrimental effects of the proposed use;



- (3) The reasonable conditions imposed, as part of the Conditional Use Permit approval, intended to mitigate the reasonably anticipated detrimental effects of the proposed use;
- (4) The reasons why the imposed conditions are anticipated or hoped to mitigate the reasonably anticipated detrimental effects of the proposed use;
- (5) The evidence, if any, identified regarding the ability of the imposed conditions to mitigate the reasonably anticipated detrimental effects of the proposed use.

In response to the City Code requirement for findings of fact, the following are staff reviews and comments on the potential effects of this application should it be approved, upon adjacent and nearby people and property.

#### **REVIEWS**

<u>Planning Division Review</u>. The Tooele City Planner has completed his review of the Conditional Use Permit submission and has issued a recommendation to **approve** the request with the following findings:

- 1. A parking lot landscaping plan needs to be submitted and comply with all the parking lot landscaping requirements as found in TCC 7-4-9 (3).
- 2. The proposed development plans meet the intent, goals, and objectives of the Tooele City General Plan.
- 3. The proposed development plans meet the requirements and provisions of the Tooele City Code.
- 4. The proposed development plans will not be deleterious to the health, safety, and general welfare of the general public nor the residents of adjacent properties.
- 5. The proposed development conforms to the general aesthetic and physical development of the area.
- 6. The public services in the area are adequate to support the subject development.
- 7. The findings of fact for this proposed Conditional Use Permit request have been identified and the conditions proposed are intended to mitigate the reasonably anticipated detrimental impacts, as required by Tooele City Code Section 7-5-4.

<u>Engineering Review</u>. The City Engineer has designed this new parking lot and has consulted regularly with Community Development Staff to ensure the parking lot meets all ordinances and standards as required by Tooele City Code 7-4 regarding drive aisle widths, parking stall dimensions and correct placement of parking row end caps.

<u>Public Works Review</u>. Public Works has not provided any feedback regarding this Conditional Use Permit request.

**Economic Development**. The Economic Development Director has no comment.

<u>Tooele City Fire Department Review</u>. The Fire Department has not provided any feedback regarding this Conditional Use Permit request.

<u>Noticing.</u> Notice of the public hearing has been properly posted and issued as outlined in the City and State Codes.

No comments or questions from the public have been received.

#### STAFF RECOMMENDATION

Staff recommends APPROVING this Conditional Use Permit request.

#### **MODEL MOTIONS**



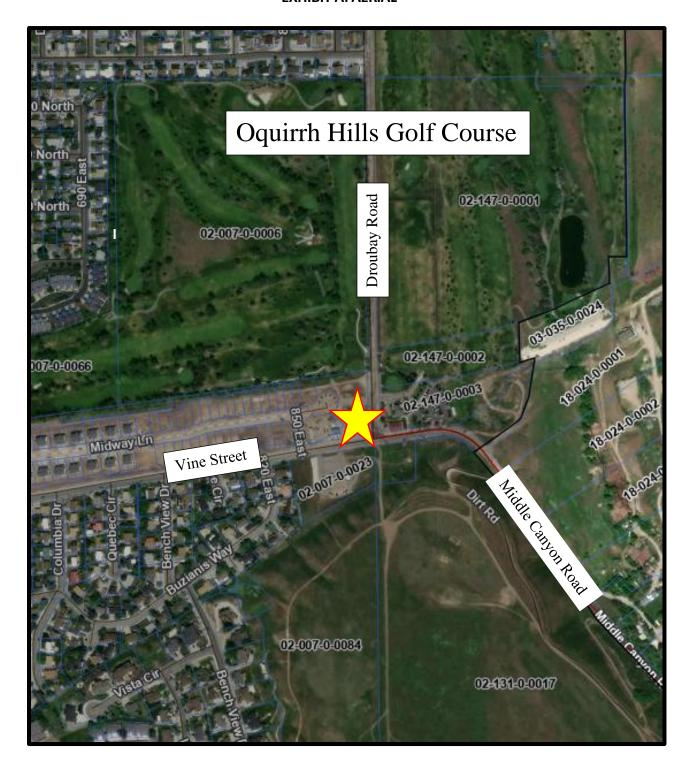
Sample Motion for Approval – "I move we APPROVE the request for Conditional Use Permit, application #2025050 by Tooele City Corporation to permit the conditional use of "Public Buildings, Facilities, & Parks" on 1.44 acres of property on the northwest corner of Vine Street and Droubay Road in the R1-7 zoning district based on the findings listed in the Staff Report dated May 23, 2025."

1. List any additional finding and/or condition.

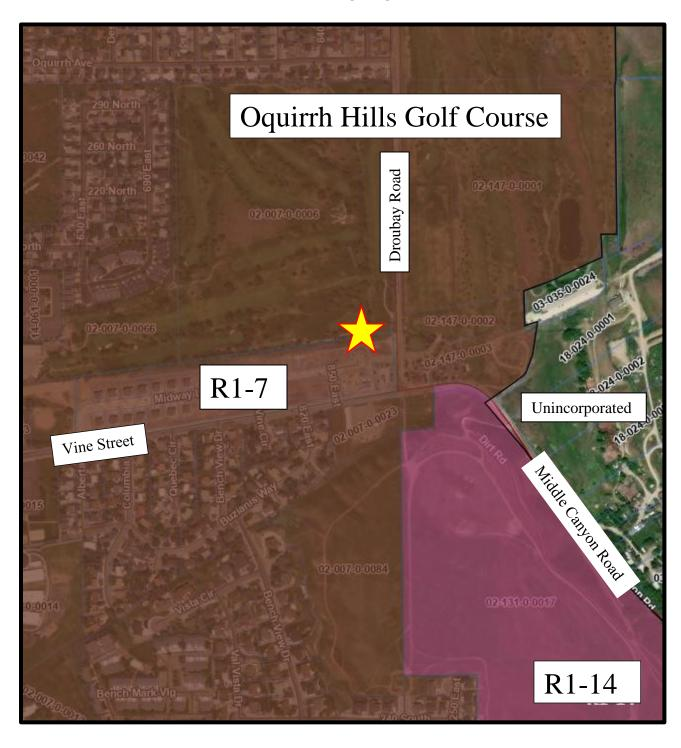
Sample Motion for Denial – "I move we DENY the request for Conditional Use Permit, application #2025050 by Tooele City Corporation to permit the conditional use of "Public Buildings, Facilities, & Parks" on 1.44 acres of property on the northwest corner of Vine Street and Droubay Road in the R1-7 zoning district based on the findings listed in the Staff Report dated May 23, 2025."

1. List any findings of fact.

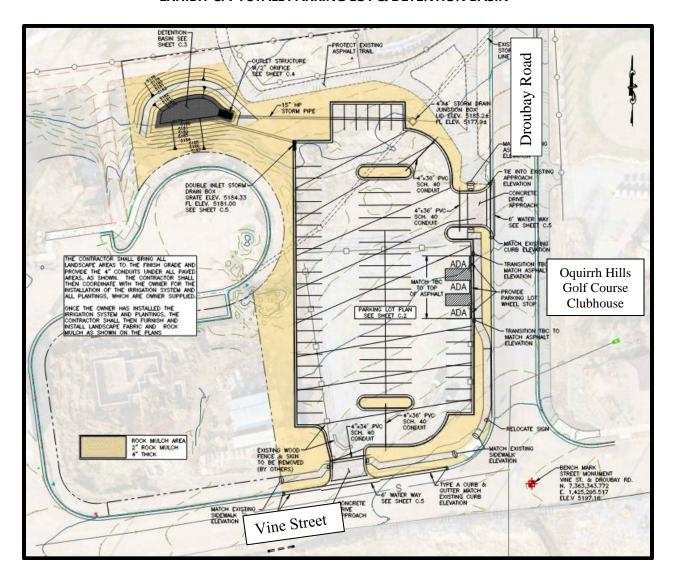
## **EXHIBIT A: AERIAL**



#### **EXHIBIT B: ZONING**



#### **EXHIBIT C: 74 STALL PARKING LOT & DETENTION BASIN**



May 14, 2025



## Tooele City Planning Commission Business Meeting Minutes

**Date:** May 14, 2025 **Time:** 7:00 pm

Place: Tooele City Hall, Council Chambers

90 North Main Street, Tooele, Utah

#### **Planning Commissioners Present**

Matt Robinson Melanie Hammer Jon Proctor Tyson Hamilton Kelley Anderson Weston Jensen Jon Gossett

#### **Excused**

Chris Sloan Weston Jensen Alison Dunn

#### **Council Member Liaisons**

Maresa Manzione Ed Hansen

#### **Staff Present**

Kent Page, City Planner
Paul Hansen, City Engineer
Andrew Aagard, Community Development Director
Chris Nielsen, IT Director

Minutes Prepared by Alicia Fairbourne

#### 1. Pledge of Allegiance

Chairman Robinson opened the meeting at 7:00 p.m. and led the Pledge of Allegiance.

#### 2. Roll Call

Matt Robinson, Present Melanie Hammer, Present Jon Proctor, Present Tyson Hamilton, Present

**Tooele City Planning Commission** 



Kelley Anderson, Present Weston Jensen, Present Jon Gossett, Present

Chairman Robinson opened the item by clarifying that the conditional use permit for a daycare/preschool, originally noticed for the meeting, would not be addressed.

3. Public Hearing and Decision to consider a request by Kyle Mathews & Old Hickory Building and Shed for Conditional Use Approval for "Accessory Outdoor Sales and Display Incidental to an Allowed Use" in the General Commercial Zoning District at 1094 N. Main Street.

Mr. Page presented the location and zoning of the property and explained that while a full site plan was not required, a layout was needed to assess parking and shed placement. A revised site plan had been submitted shortly before the meeting, but staff had not yet completed their review. Staff recommended approval with conditions: that the applicant meet parking code requirements and work with staff on shed placement to ensure compliance with the 40-foot clear view triangle, traffic flow, and fire safety standards.

There being no questions from the Commission, Chairman Robinson opened the floor for public comment at 7:04 p.m. There were no comments. The floor was closed.

Colton Bane, representing Old Hickory Building and Sheds, addressed the Commission and affirmed their intent to comply with all requirements. He explained that their low-traffic business model involved flexible shed layouts, and that they were willing to make adjustments to address parking and safety concerns.

Commissioners discussed the clarity of the proposed conditions. Commissioner Hammer expressed concern that the wording "work with staff" might be too vague if disagreements were to arise. Mr. Aagard advised that the Commission could clarify specific impacts to make the conditions enforceable. Commissioner Anderson inquired about parking calculations and confirmed with staff that code required nine stalls based on the full building square footage. The current plan only showed five, which would need to be revised.

The Commission concluded that the applicant appeared willing to cooperate and that staff's recommended conditions were appropriate, with the understanding that compliance with code would be required.

Motion: Commissioner Proctor moved to approve the request for a Conditional Use Permit, application 2025044 by Kyle Mathew and Old Hickory Building and Sheds representing Mathews Holding Company, LLC to permit the use of "accessory outdoor sales and display incidental to an allowed use" on property addressed at 1094 North Main Street in the General Commercial zoning district based on the findings of fact and subject to the conditions listed in the staff report dated May 9, 2025. Commissioner Gossett made the second. The vote was as follows: Commissioner Hammer, "Aye"; Commissioner Proctor, "Aye"; Commissioner Gossett, "Aye"; Commissioner Hamilton, "Aye"; Commissioner Anderson, "Aye"; Chairman Robinson, "Aye". The motion passed.

4. Public Hearing and Recommendation to consider a request by Boyd Brown representing Grow Development, LLC for a Land Use Map Amendment in the General Plan of 11.7 acres from Medium Density Residential (preferred zoning districts R1-7, R1-8, R1-10) to Light Industrial (preferred zoning districts Light Industrial, Industrial Service) for the Fire Station Business Park located at 249 E. 1000 North.

The applicant sought to change the designation from Medium Density Residential to Light Industrial to support a future zoning map amendment and development of a flex-use light industrial business park.

Mr. Page explained the property's current designation and zoning context, noting that the proposed change was significantly different from the existing residential classification. He mentioned this was the second land use

# **Community Development Department**



request for the property in a year—the first, seeking high-density residential, was denied due to water limitations. Mr. Aagard clarified that commercial and industrial uses allow the City Council to allocate water based on economic benefit, whereas residential uses require the applicant to provide water shares.

At 7:21 p.m., Chairman Robinson opened the floor for public comments.

*Richard Stribling* voiced strong opposition, citing an abundance of existing industrial land, traffic concerns on 1000 North, and a preference for residential development that could provide long-term community benefit and housing. He argued the proposal would benefit a single developer rather than the broader community.

There being no further comments from the public, Chairman Robinson closed the floor at 7:24 p.m.

Applicant Jake Grow of Grow Development addressed the Commission, expressing appreciation for public input and explaining that the project aimed to support local small businesses with for-sale flex spaces. He described the proposal as a transitional buffer between commercial and residential areas that could foster economic growth without the water burden of residential housing.

Commissioners discussed potential impacts of introducing a light industrial zone adjacent to existing or future residential areas. Commissioner Hamilton raised concerns about long-term compatibility and asked for clarification on the types of uses permitted in light industrial and industrial service zones. Mr. Aagard responded that the proposed zone allowed for lighter commercial and industrial activities without significant negative impacts, though it would permit more intensive uses than a commercial district.

Chairman Robinson concluded that although light industrial could serve as a transitional zone, he personally did not believe this was the right location for it, given the surrounding residential context and the existing land use map. The Commission did not take formal action at this point in the discussion.

Motion: Commissioner Hamilton moved to forward a negative recommendation to the City Council for the Fire Station Business Park Land Use Map Amendment request by Boyd Brown, representing Grow Development, LLC to reassign the land use for 11.7 acres from Medium Density Residential to Light Industrial, application number 2025042, based on the findings listed in the Staff Report dated May 9, 2025. Commissioner Proctor made the second. The vote was as follows: Commissioner Hammer, "Aye"; Commissioner Proctor, "Aye"; Commissioner Gossett, "Aye"; Commissioner Hamilton, "Aye"; Commissioner Anderson, "Aye"; Chairman Robinson, "Aye". The motion passed.

5. Public Hearing and Recommendation on proposed text amendments to Tooele City Codes 7-4-4; Number of Parking Spaces, 7-11a-13.1; Parking – Townhouses, Condominiums, 7-11b-5; Design Standards, Mandatory Elements, and Table 4 of 7-14-5; Table of Minimum Residential Dwelling Unit Size regarding the number of parking spaces, guest parking, exception to the garage requirement, garage sizes and the use of garage spaces to count towards required parking.

Mr. Aagard introduced the item and explained that the amendments were necessary due to state mandates affecting how cities regulate parking and garage requirements.

The state now required cities to count garage spaces and tandem parking as part of minimum parking requirements and prohibits requiring garage depths longer than 20 feet. It also prevents cities from requiring garages for owner-occupied affordable housing, defined as homes priced at or below 80% of the county median home price.

To comply, staff proposed several changes: reducing the required garage depth from 22 to 20 feet; ensuring all garage spaces count toward required parking; increasing the guest parking requirement from one stall per four units to one per three (a city-initiated change to address concerns about displaced vehicles); and adding exceptions for affordable housing in applicable code sections.

# **Community Development Department**



Chairman Robinson and Commissioner Hamilton expressed concerns about the impact on neighborhood aesthetics, snow plowing, and code enforcement, particularly as more vehicles may be parked on the street due to garages being used for storage. Commissioner Anderson acknowledged the state's intention to improve housing affordability but questioned whether the increased guest parking requirement conflicted with that goal. He also raised concerns about the enforceability of the affordable housing definition over time, especially if owner-occupied units were later rented out.

There being no further comments from the Commission, Chairman Robinson opened the floor for public comments at 7:42 p.m. There were none. The floor was closed.

The Commission recognized that although the changes may present practical challenges, adopting the amendments was necessary to bring Tooele City into compliance with state law.

Motion: Commissioner Proctor moved to forward a positive recommendation to the City Council for the proposed amendments to Tooele City Codes 7-4-4; Number of Parking Spaces, 7-11a-13.1; Parking – Townhouses, Condominiums, 7-11b-5; Design Standards, Mandatory Elements and Table 4 of 7-14-5; Table of Minimum Residential Dwelling Unit Size, regarding the number of guest parking spaces, providing an exception to the garage requirement for affordable housing, defining affordable housing for parking purposes, reduction of garage depth requirements, and making all garage parking spaces satisfy parking requirements based on the Staff Report and it being in compliance with the State. Chairman Robinson made the second. The vote was as follows: Commissioner Hammer, "Aye"; Commissioner Proctor, "Aye"; Commissioner Gossett, "Aye"; Commissioner Hamilton, "Aye"; Commissioner Anderson, "Aye"; Chairman Robinson, "Aye". The motion passed.

# 6. <u>Public Hearing and Recommendation proposed amendment to Tooele City Code 7-19-35, Minor Residential Subdivision, Regarding Minor Subdivisions in Commercial and Industrial Zoning Districts</u>

Mr. Aagard presented the amendment and explained that the current ordinance only permitted minor subdivisions in residential zones, inadvertently excluding commercial and industrial zones – even when those subdivisions met all other criteria.

Mr. Aagard noted that minor subdivisions combined preliminary and final plat reviews into a single step, streamlining the process for both applicants and staff. He argued that since commercial and industrial subdivisions were typically small and infrastructure needs were addressed through site plan review, there was no reason to require them to go through the full subdivision process. Staff recommended simply removing the word "residential" from the ordinance to allow qualifying subdivisions in all zoning districts to use the minor subdivision process.

There being no questions or concerns from the Commission, Chairman Robinson opened the floor for public comment at 7:49 p.m. There were none. The floor was closed.

Motion: Chairman Robinson moved to forward a positive recommendation to the City Council for the proposed amendment to Tooele City Code 7-19-35 regarding minor subdivisions and commercial and industrial zoning. Commissioner Hamilton made the second. The vote was as follows: Commissioner Hamilton, "Aye"; Commissioner Proctor, "Aye"; Commissioner Gossett, "Aye"; Commissioner Hamilton, "Aye"; Commissioner Anderson, "Aye"; Chairman Robinson, "Aye". The motion passed.



# 7. <u>Decision on a Site Plan Review request by Howard Schmidt representing Ledger Cove, LLC to approve a Multi-Family Residential Site Plan on 15 acres boarding 1000 N. and Franks Drive in the MR-16 zoning district.</u>

Mr. Page presented the proposal, which included 228 total units – 108 apartments and 120 townhomes – spread across 26 buildings. The project complied with zoning requirements for MR-16 and met standards for setbacks, parking, architecture, and amenities.

The site plan included 358 parking spaces, exceeding the required 333, with half of those being covered. Proposed amenities included a clubhouse, pool, three pickleball courts, a pavilion, and a tot lot. Landscaping covered 26% of the site, exceeding the 25% minimum. However, staff noted that only 8% of the landscaping was identified as playable surface, falling short of the required 25%. In addition, the perimeter fencing detail did not meet the code's maximum spacing of 10 feet between pillars and would need adjustment. Floor plans also needed to be submitted for full code compliance.

Chairman Robinson expressed concern over the discrepancy in playable surface, questioning whether the plan should be approved if it did not meet that standard. Mr. Aagard acknowledged the ambiguity in how "playable surface" was defined and explained that staff missed this detail in earlier reviews. He stated the Planning Commission could consider sod areas, pool space, and even small private yard spaces behind townhomes as potentially qualifying.

Brett Lovell, representing the Applicant, addressed the Commission, expressing surprise at the last-minute issues and noting their long-term investment and cooperation with the city. He stated they were willing to make the necessary adjustments and hoped for approval with conditions rather than delay.

The Commission discussed whether to consider the additional areas as playable surface and whether it was within their purview to approve the site plan with staff's recommended conditions. Mr. Aagard confirmed that the Commission could approve the plan with conditions or choose to table it for further review. The matter was then left open for further Commission discussion or a motion.

Motion: Commissioner Hammer moved to approve the Site Plan Design Review Request by Howard Schmidt, representing Ledger Cove, LLC, to be located near the intersection of 1000 North Street and Franks Drive, application number 23-576, based on the findings and subject to the conditions listed in the staff report dated May 9, 2025. Commissioner Anderson made the second. The vote was as follows: Commissioner Hammer, "Aye"; Commissioner Proctor, "Aye"; Commissioner Gossett, "Aye"; Commissioner Hamilton, "Aye"; Commissioner Anderson, "Aye"; Chairman Robinson, "Aye". The motion passed.

8. Decision on Preliminary Plat request by Dave Irving representing Zenith Development to approve the Lex Townhomes Lot 105 Subdivision Plat Amendment (Amending Lot 105 of The Lexington at Overlake Subdivision) located at the southwest corner of 1300 North and 680 West in the MR-16 zoning district.

Mr. Page presented the item, noting that the proposal would amend an existing one-lot subdivision – Lot 105 of the Lexington at Overlake Subdivision – into 13 individual townhome lots on approximately 1.29 acres. The property was currently zoned MR-16.

The proposed plat included 13 residential lots, one common area, and two limited common areas. Mr. Page explained that all public improvements had already been addressed and dedicated as part of the original subdivision, so no new public infrastructure would be required with this amendment.

Staff recommended approval, subject to standard conditions including compliance with city code, square footage requirements, Public Works policies, and fire regulations. Commissioner Proctor asked whether this was a continuation of the existing development in the area, which staff confirmed. No further discussion or objections were raised.

# Tooele City

# **Community Development Department**

Motion: Commissioner Proctor moved to approve the Preliminary Subdivision Plan for Lot 105 Townhomes of Lexington at Overlake, requested by Building Dynamics application number 2025030, based on the findings and subject to the conditions listed in the Staff Report dated May 9, 2025. Commissioner Hamilton made the second. The vote was as follows: Commissioner Hammer, "Aye"; Commissioner Proctor, "Aye"; Commissioner Gossett, "Aye"; Commissioner Hamilton, "Aye"; Commissioner Anderson, "Aye"; Chairman Robinson, "Aye". The motion passed.

#### 9. <u>City Council Reports</u>

Council Member Manzione summarized key actions from the most recent City Council meeting. She noted that the Council had approved a zoning ordinance for the Residential Service District as requested by Perry Homes. They also adopted the tentative budget for the upcoming fiscal year, which did not include a property tax increase. Additionally, the Council approved the installation of a traffic signal at 2000 North and Aaron Drive, near the hospital and Maverik. No questions were raised by the Commission following her report.

#### 10. Review and Decision – Minutes of the Planning Commission meeting held April 23, 2025.

There were no corrections to the minutes.

Motion: Commissioner Proctor moved to approve the April 23, 2025 meeting minutes as presented. Commissioner Anderson made the second. The vote was as follows: Commissioner Hammer, "Aye"; Commissioner Proctor, "Aye"; Commissioner Gossett, "Aye"; Commissioner Hamilton, "Aye"; Commissioner Anderson, "Aye"; Chairman Robinson, "Aye". The motion passed.

#### 11. Adjourn

There being no further business, Chairman Robinson adjourned the meeting at 8:08 p.m.
The content of the minutes is not intended, nor are they submitted, as a verbatim transcription of the meeting.
These minutes are a brief overview of what occurred at the meeting.
Approved this day of May, 2025
Matt Robinson, Tooele City Planning Commission Chair